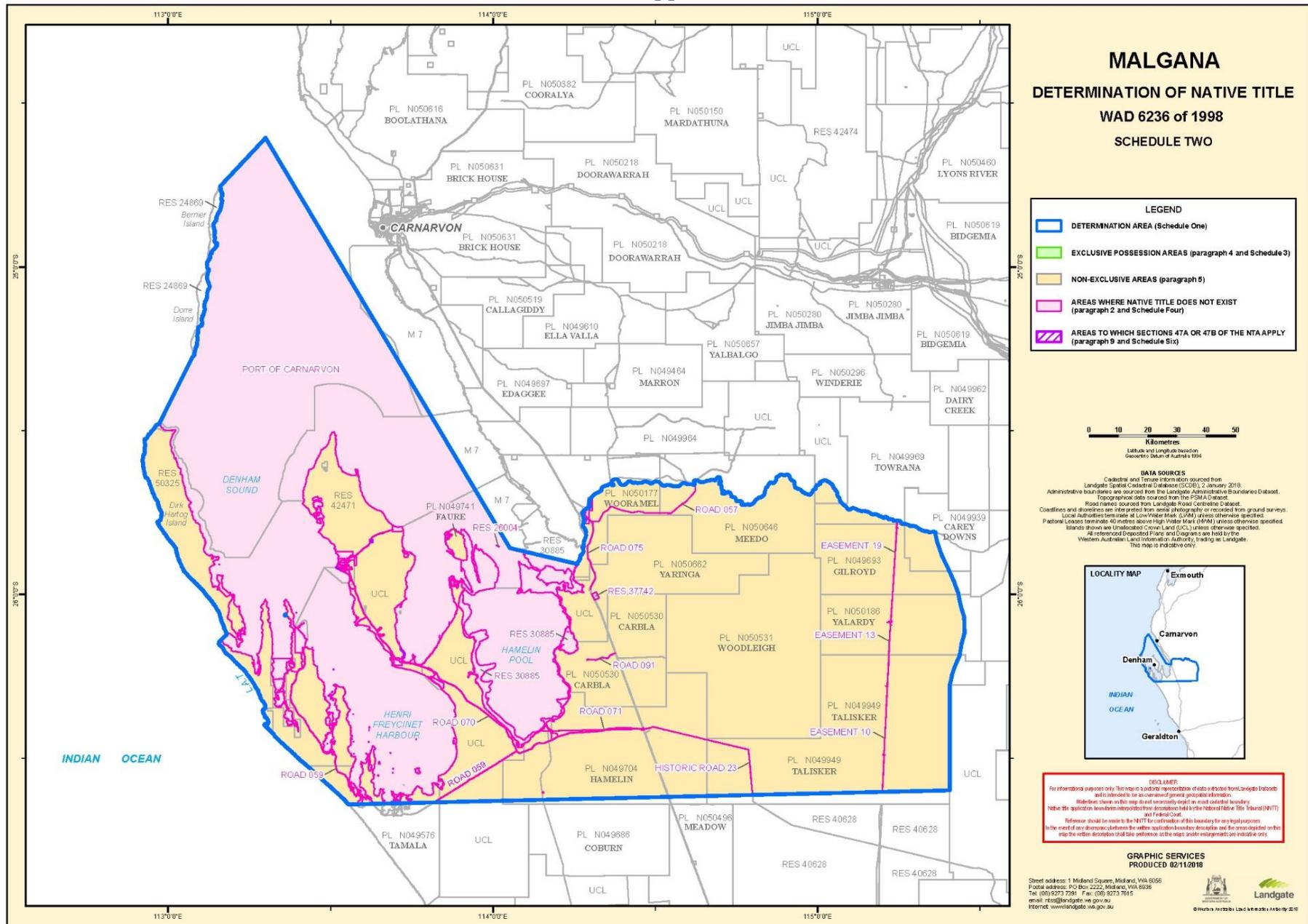
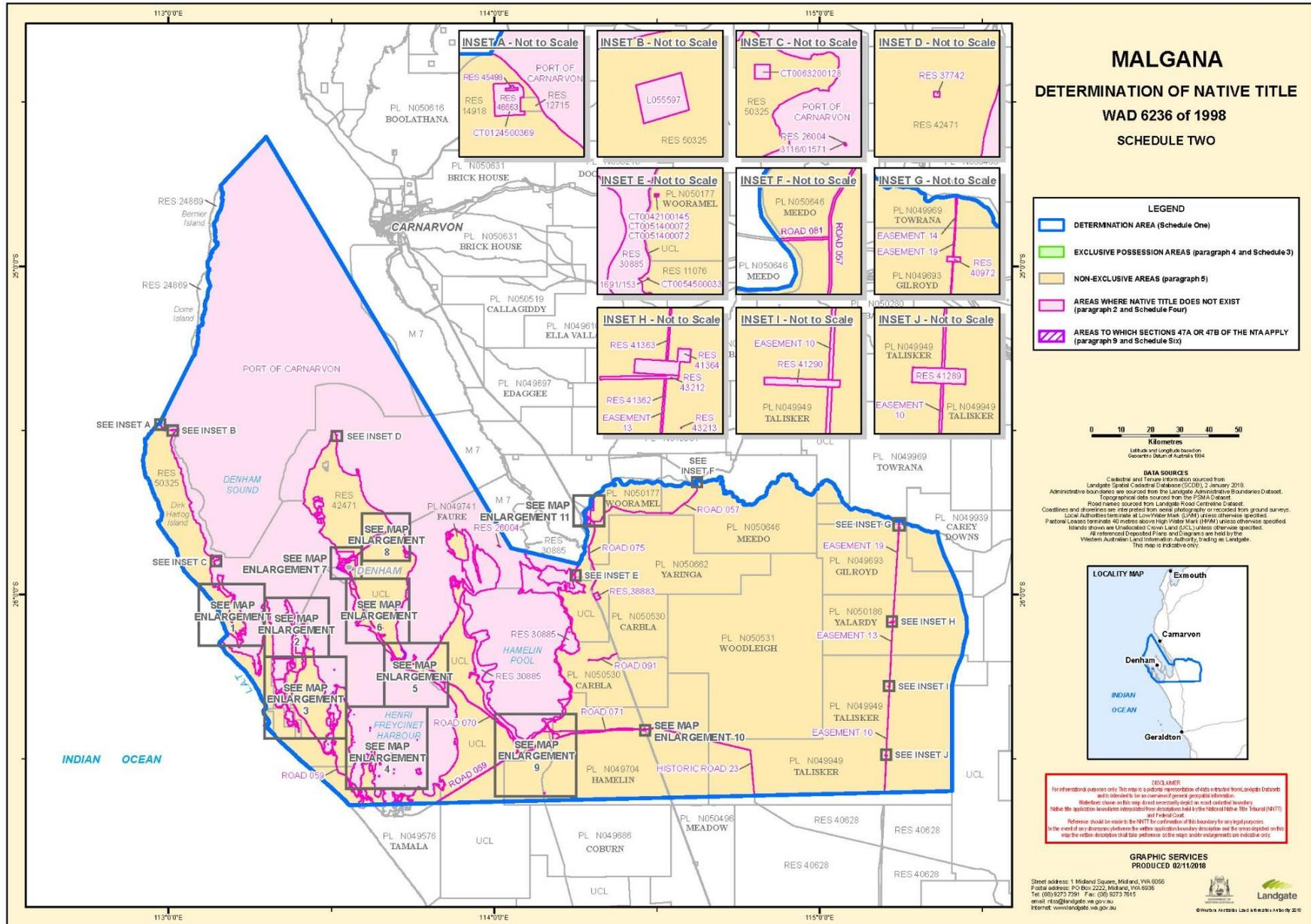


SCHEDULE TWO
MAPS OF THE DETERMINATION AREA





MALGANA
DETERMINATION OF NATIVE TITLE
WAD 6236 of 1998
SCHEDULE TWO

LEGEND

- ▭ DETERMINATION AREA (Schedule One)
- ▭ EXCLUSIVE POSSESSION AREAS (paragraph 4 and Schedule 3)
- ▭ NON-EXCLUSIVE AREAS (paragraph 5)
- ▭ AREAS WHERE NATIVE TITLE DOES NOT EXIST (paragraph 2 and Schedule Four)
- ▭ AREAS TO WHICH SECTIONS 47A OR 47B OF THE NTA APPLY (paragraph 9 and Schedule Six)



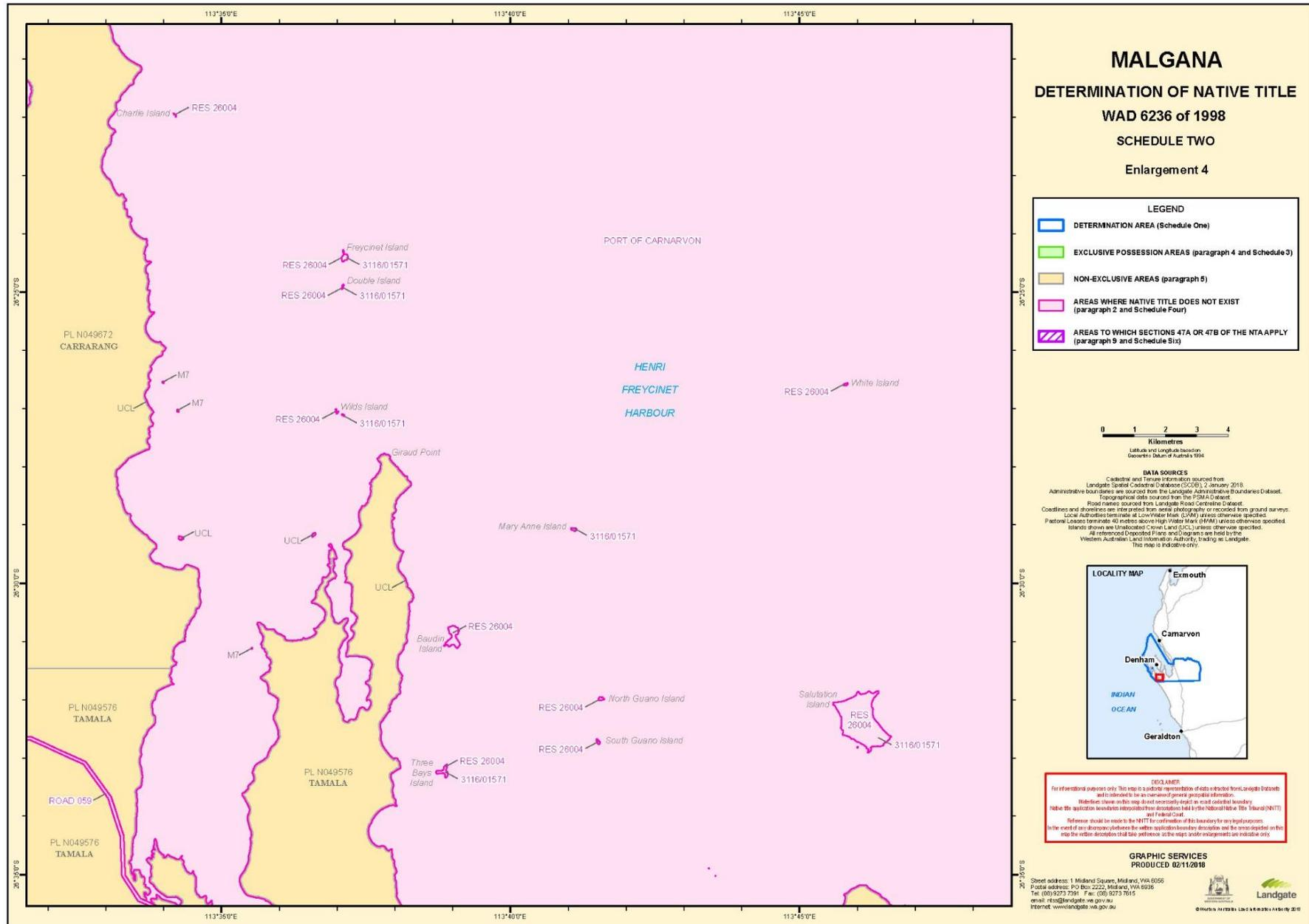
DATA SOURCES
 Cadastral and Titles information sourced from Landgate Spatial Cadastre Database (SCDB), 2 January 2018.
 Administrative boundaries are sourced from the Landgate Administrative Boundaries Dataset.
 Topographical data sourced from the PSM 0 dataset.
 Road names sourced from Landgate Road Network Dataset.
 Coordinates and shorelines are inferred from aerial photography or recorded from ground surveys.
 Local Authorities terminate at Low Water Mark (LWM) unless otherwise specified.
 Pastoral Leases terminate 40 metres above High Water Mark (HWM) unless otherwise specified.
 Islands shown are Unincorporated Crown Land (UCL) unless otherwise specified.
 All referenced Diagrams Plans and Diagrams are held by the Western Australian Land Information Authority, Trading as Landgate.
 This map is indicative only.

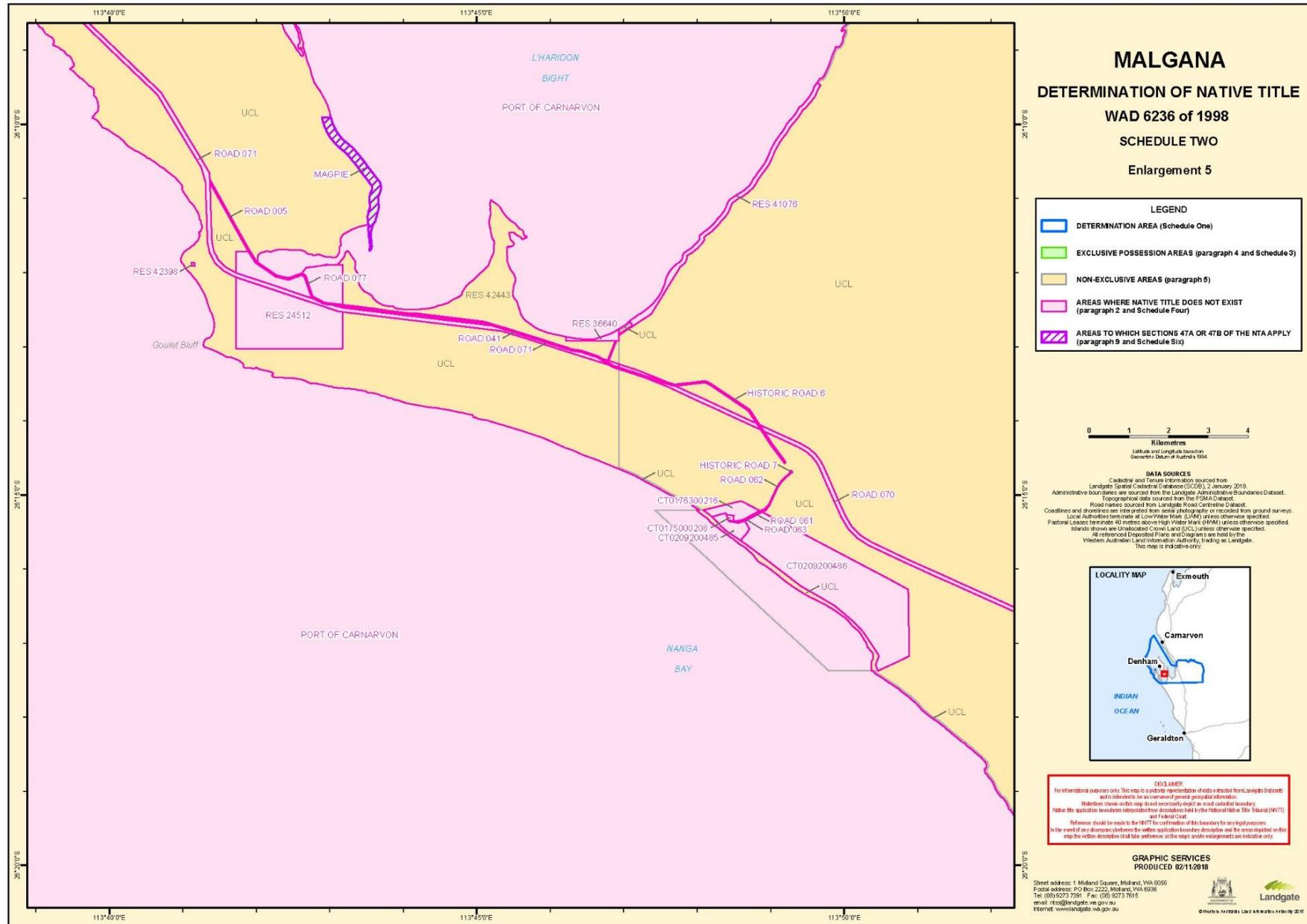


DISCLAIMER
 For information purposes only. This map is a pictorial representation of data extracted from Landgate Database and is intended to be an overview general purpose information.
 Boundaries shown on this map do not necessarily reflect the exact cadastral boundary.
 While the application boundaries are not subject to dispute, they are not subject to the Native Title (NT) Act and Federal Court.
 Reference should be made to the NTIT for confirmation of this boundary for any legal purposes.
 In the event of any discrepancy between the vector application boundary description and the one displayed on this map, the vector description shall take preference, unless the map and/or enlargements are indicated only.

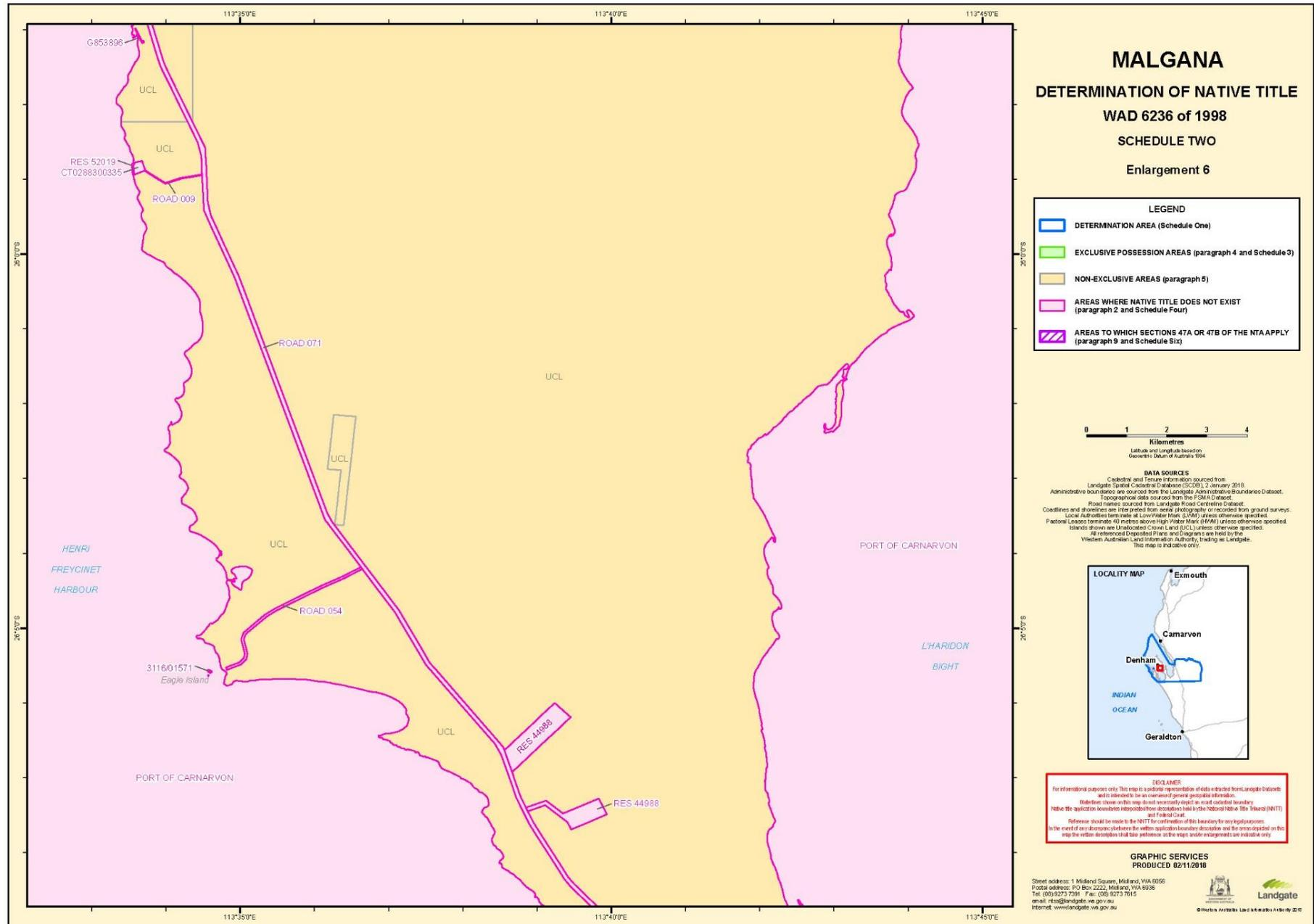
GRAPHIC SERVICES
 PRODUCED 02/11/2018

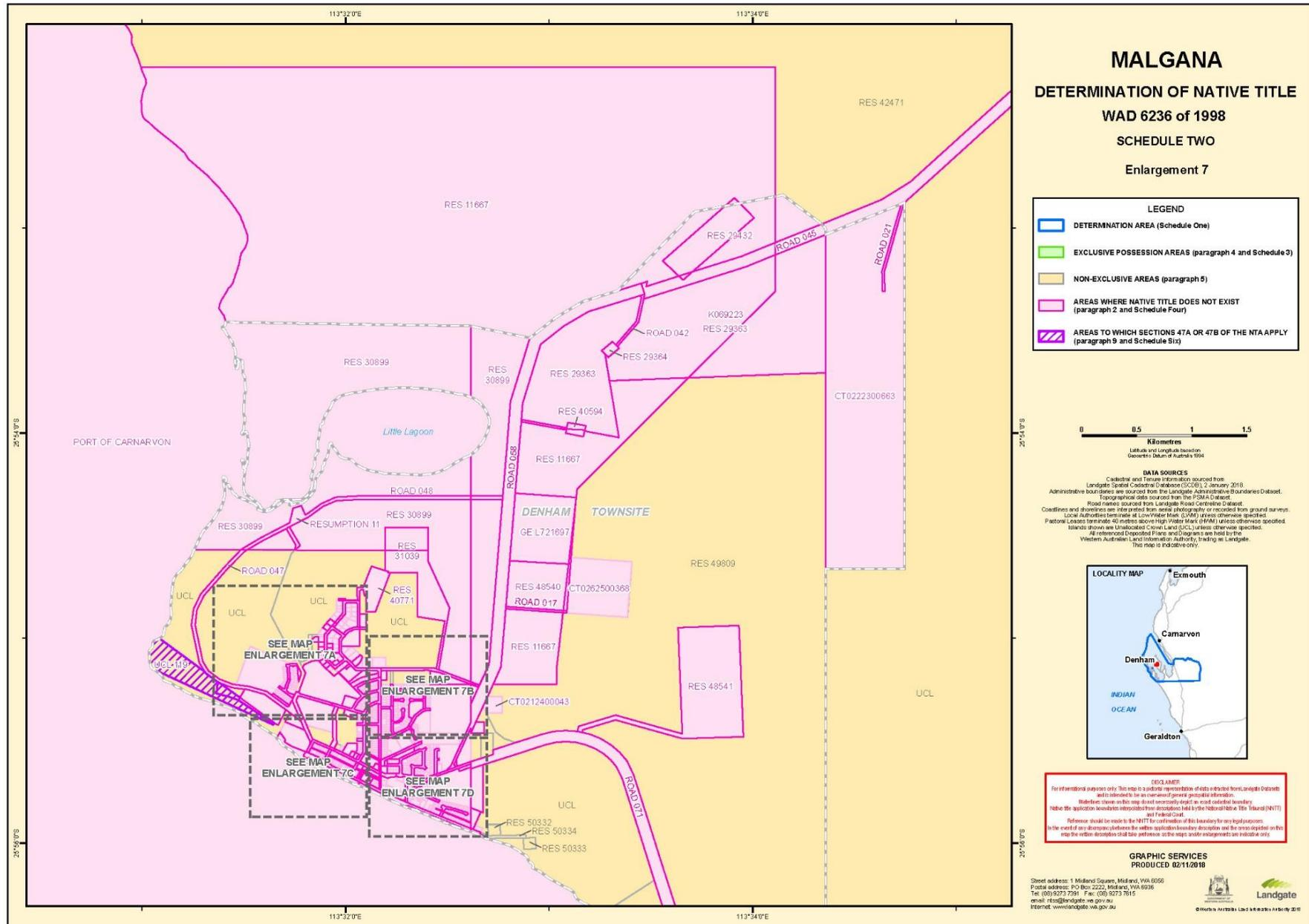
Street address: 1 Midland Square, Midland, WA 8056
 Postal address: PO Box 2222, Midland, WA 8056
 Tel: (08) 9273 7591 Fax: (08) 9273 7015
 email: info@landgate.wa.gov.au
 Internet: www.landgate.wa.gov.au





© 1998-2018 Land Information Authority





MALGANA

DETERMINATION OF NATIVE TITLE

WAD 6236 of 1998

SCHEDULE TWO

Enlargement 7

LEGEND

- DETERMINATION AREA (Schedule One)
- EXCLUSIVE POSSESSION AREAS (paragraph 4 and Schedule 3)
- NON-EXCLUSIVE AREAS (paragraph 5)
- AREAS WHERE NATIVE TITLE DOES NOT EXIST (paragraph 2 and Schedule Four)
- AREAS TO WHICH SECTIONS 47A OR 47B OF THE NTA APPLY (paragraph 9 and Schedule Six)



Kilometres

Latitude and Longitude based on Geocentric Datum of Australia 1994

DATA SOURCES
 Cadastral and Tenure information sourced from Landgate Spatial Cadastral Database (SCDB) 2 January 2018.
 Administrative boundaries are sourced from the Landgate Administrative Boundaries Dataset.
 Topographical data sourced from the POSM Catalogue.
 Road names sourced from Landgate Road Centreline Dataset.
 Coastlines and shorelines are derived from aerial photography or recorded from ground surveys.
 Local Authorities terminate at Low Water Mark (LWM) unless otherwise specified.
 Pastoral Leases terminate 40 metres above high water mark (HWM) unless otherwise specified.
 Islands shown are Unallocated Crown Land (UACL) unless otherwise specified.
 All referenced Disputed Plans and Diagrams are held by the Western Australian Land Information Authority, trading as Landgate.
 This map is indicative only.

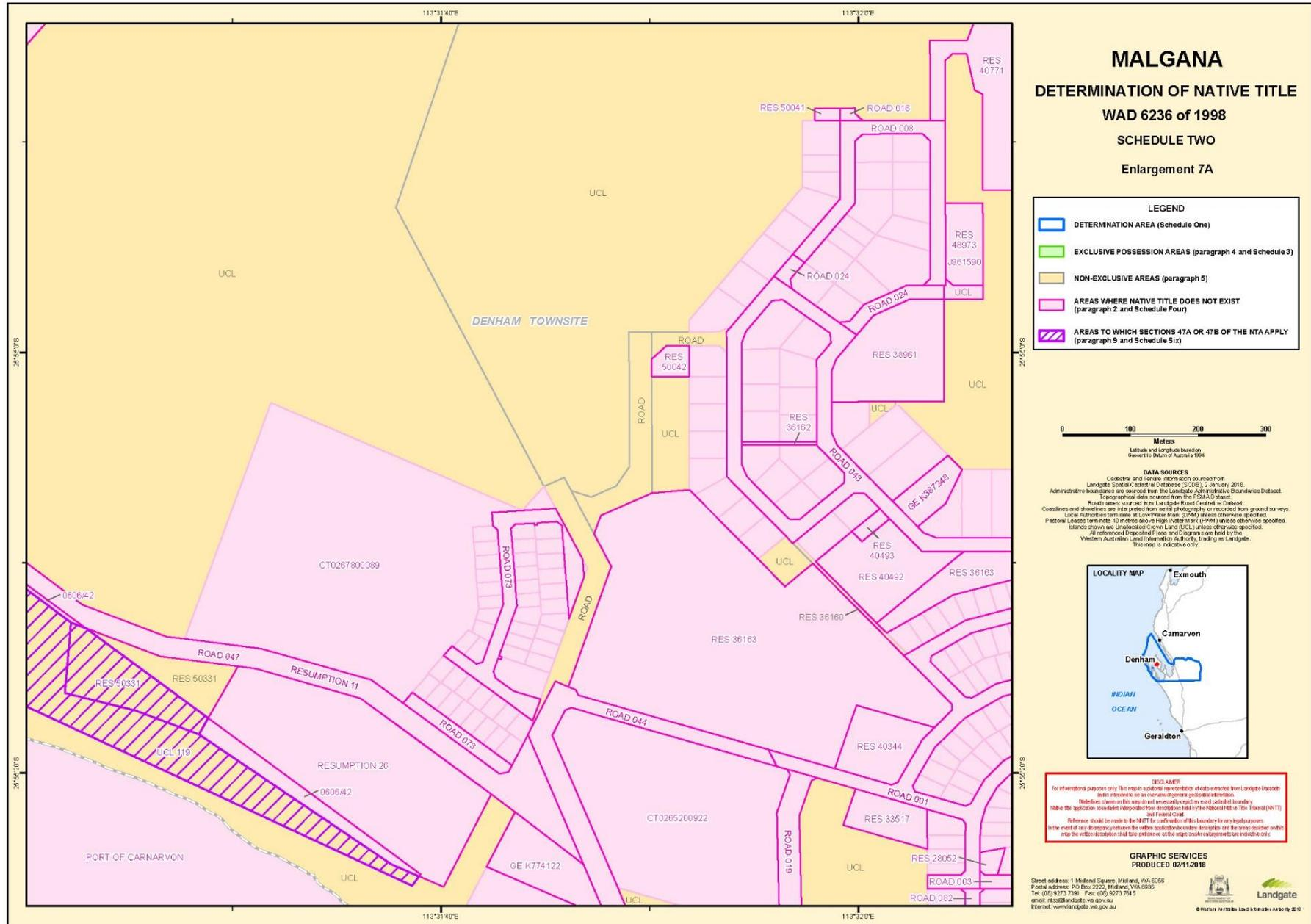


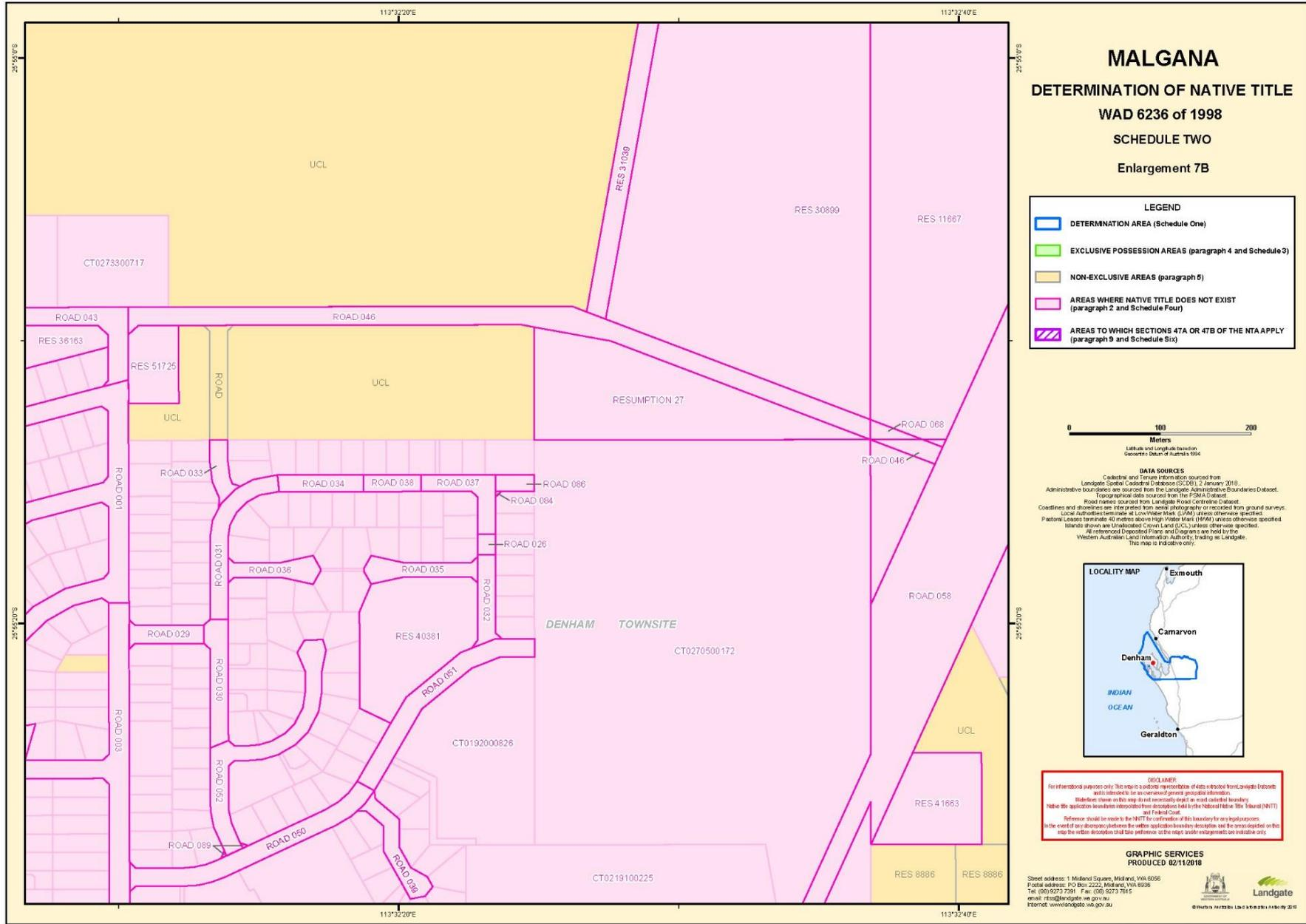
DISCLAIMER:
 For information purposes only, this map is a graphical representation of data extracted from Landgate Datasets and is intended to be an overview general indication only.
 Boundaries shown on this map do not necessarily reflect in-kind collected boundary.
 Native title application boundaries not shown from descriptions held by the National Native Title Tribunal (NNTT) and the Registrar.
 Reference should be made to the NNTT for confirmation of this boundaries for any legal purposes.
 In the event of any discrepancy between the written application boundary description and the map displayed on this map the written description shall take precedence as the maps under enlargement are indicative only.

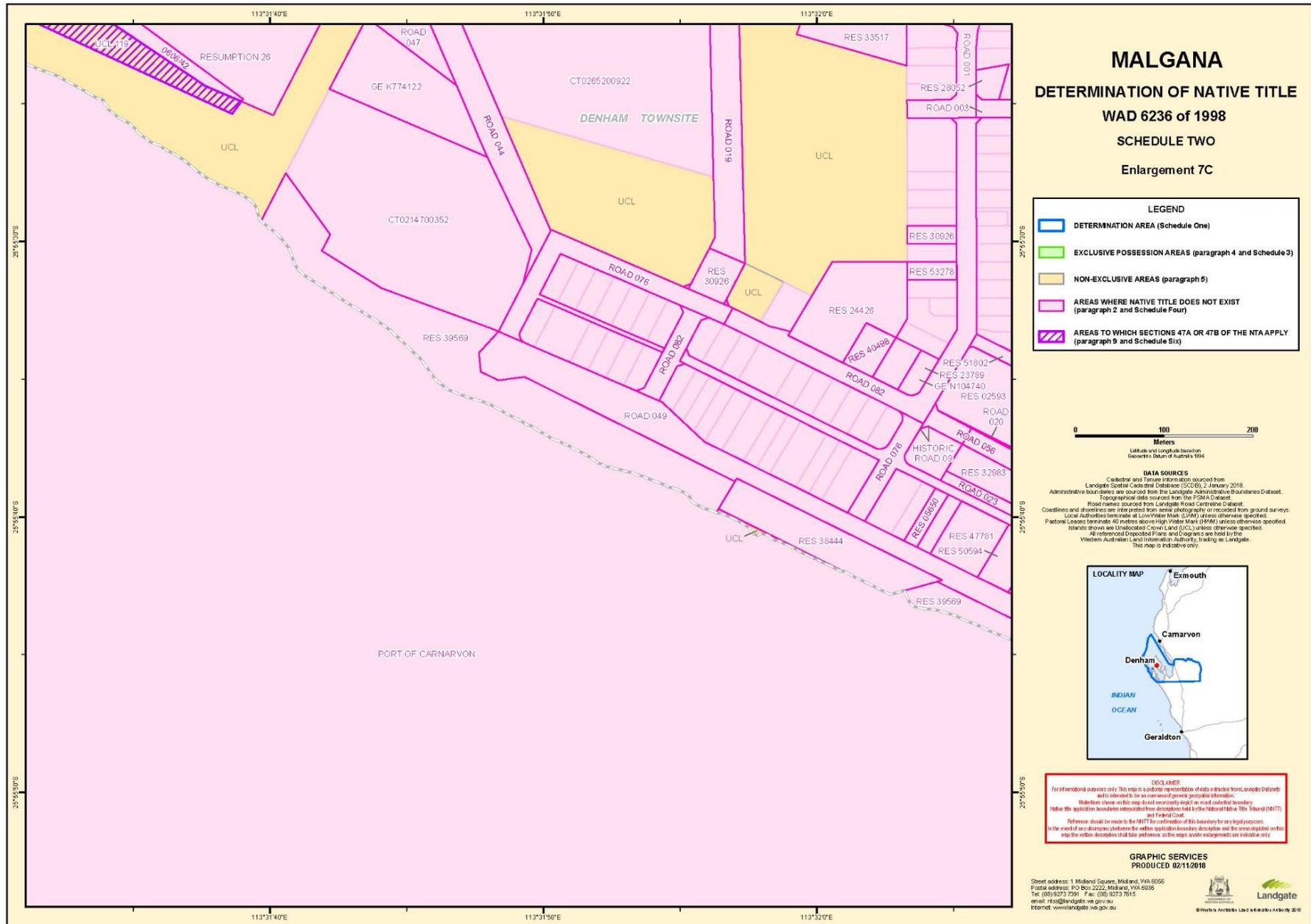
GRAPHIC SERVICES
 PRODUCED 02/11/2018

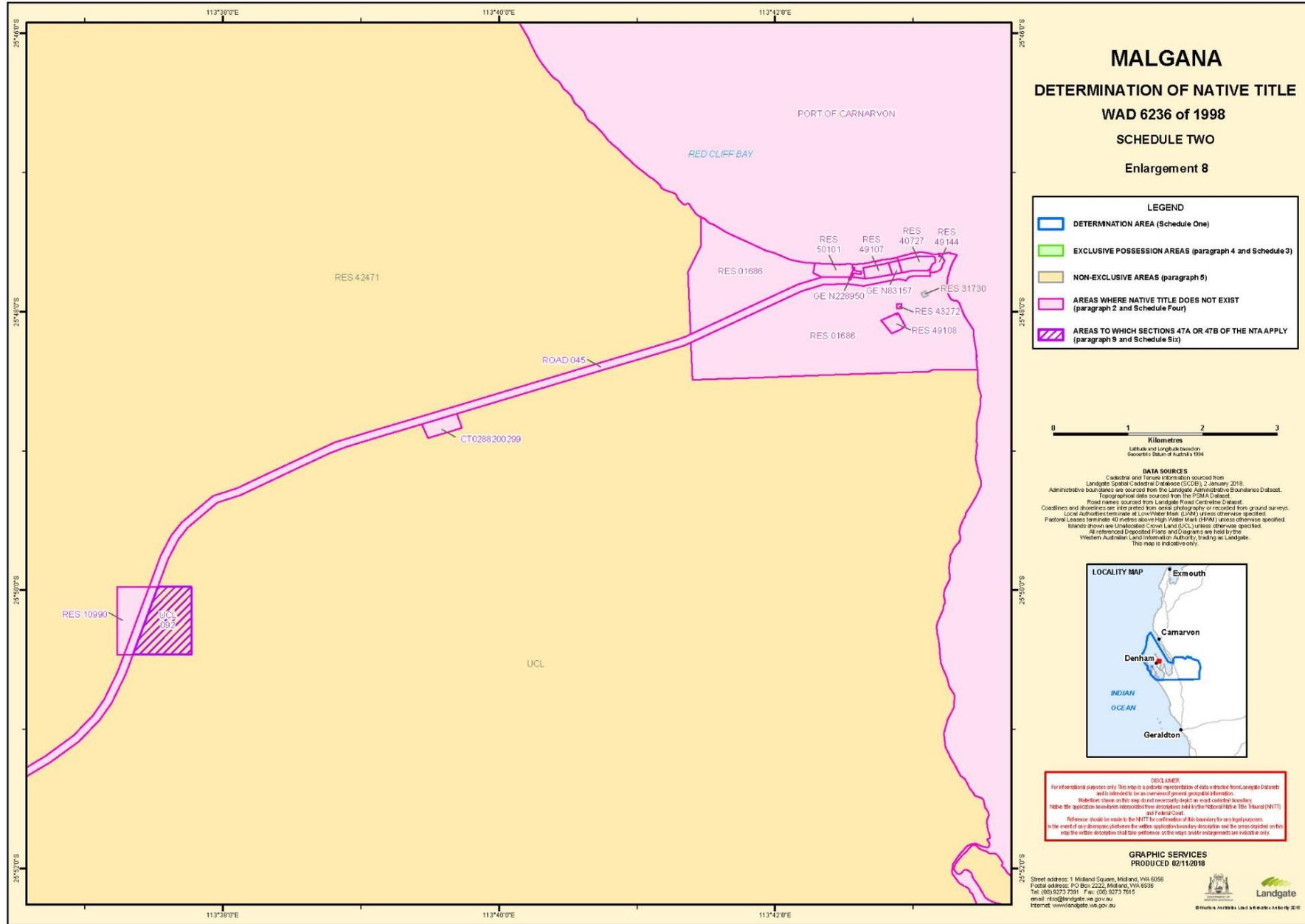
Sheet address: 1 Midland Square, Midland, WA 6306
 Postal address: PO Box 2222, Midland, WA 6306
 Tel: (08) 9273 7391 Fax: (08) 9273 7615
 email: info@landgate.wa.gov.au
 Internet: www.landgate.wa.gov.au

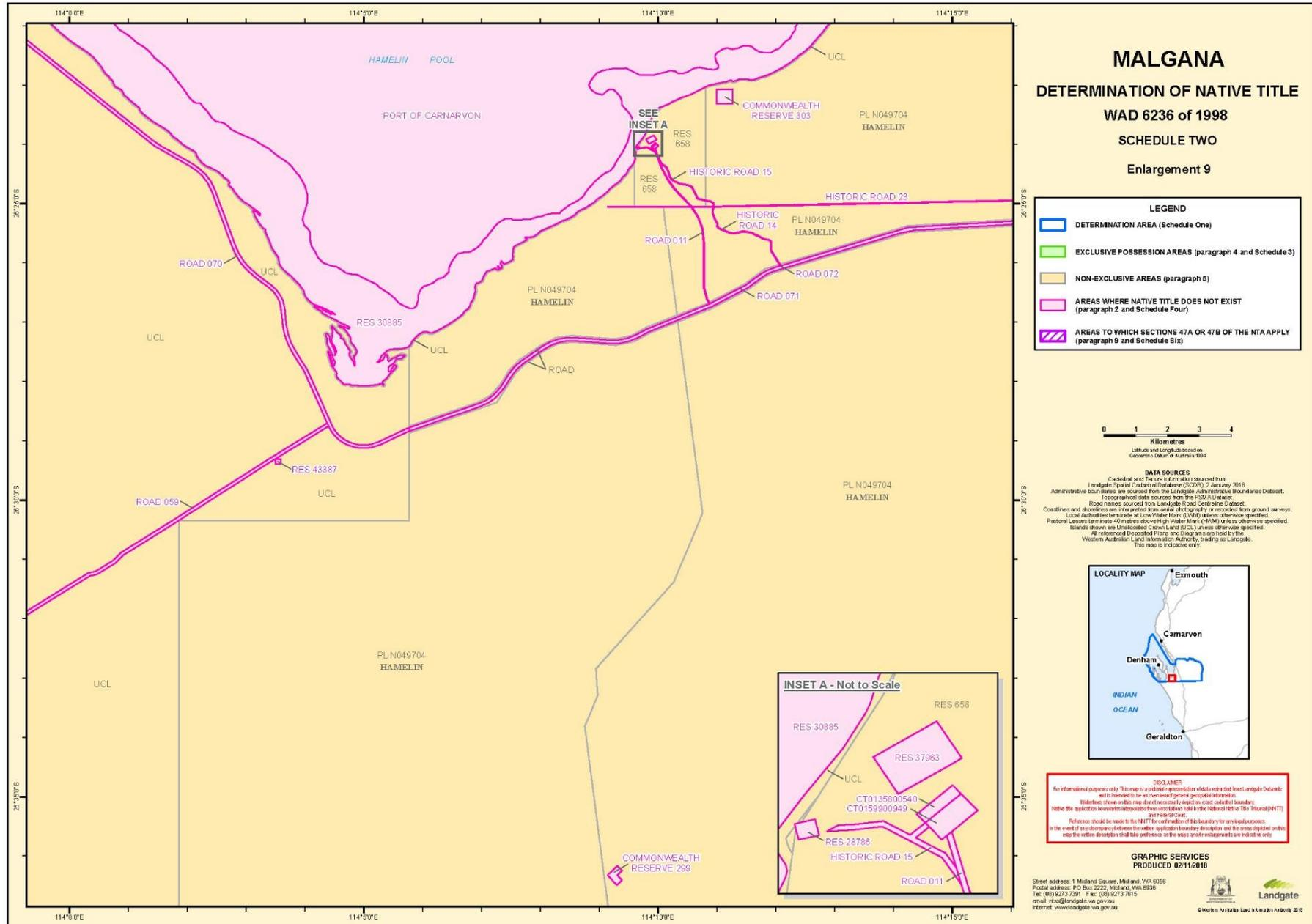












MALGANA

DETERMINATION OF NATIVE TITLE

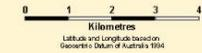
WAD 6236 of 1998

SCHEDULE TWO

Enlargement 9

LEGEND

- DETERMINATION AREA (Schedule One)
- EXCLUSIVE POSSESSION AREAS (paragraph 4 and Schedule 3)
- NON-EXCLUSIVE AREAS (paragraph 5)
- AREAS WHERE NATIVE TITLE DOES NOT EXIST (paragraph 2 and Schedule Four)
- AREAS TO WHICH SECTIONS 47A OR 47B OF THE NTA APPLY (paragraph 9 and Schedule Six)



DATA SOURCES
 Cadastral and Tenure information sourced from Landgate Spatial Cadastre Database (SCDB), 2 January 2018.
 Administrative boundaries are sourced from the Landgate Administrative Boundaries Dataset.
 Topographical data sourced from the PSMA Dataset.
 Road names sourced from Landgate Road Centreline Dataset.
 Coastlines and shorelines are either sourced from aerial photography or recorded from ground surveys.
 Local Authorities terminate at Low Water Mark (LWM) unless otherwise specified.
 Pastoral Leases terminate 40 metres above High Water Mark (HWM) unless otherwise specified.
 Islands shown are Unallocated Crown Land (UCL) unless otherwise specified.
 All referenced Deposited Plans and Diagrams are held by the Western Australian Land Information Authority, trading as Landgate.
 This map is indicative only.

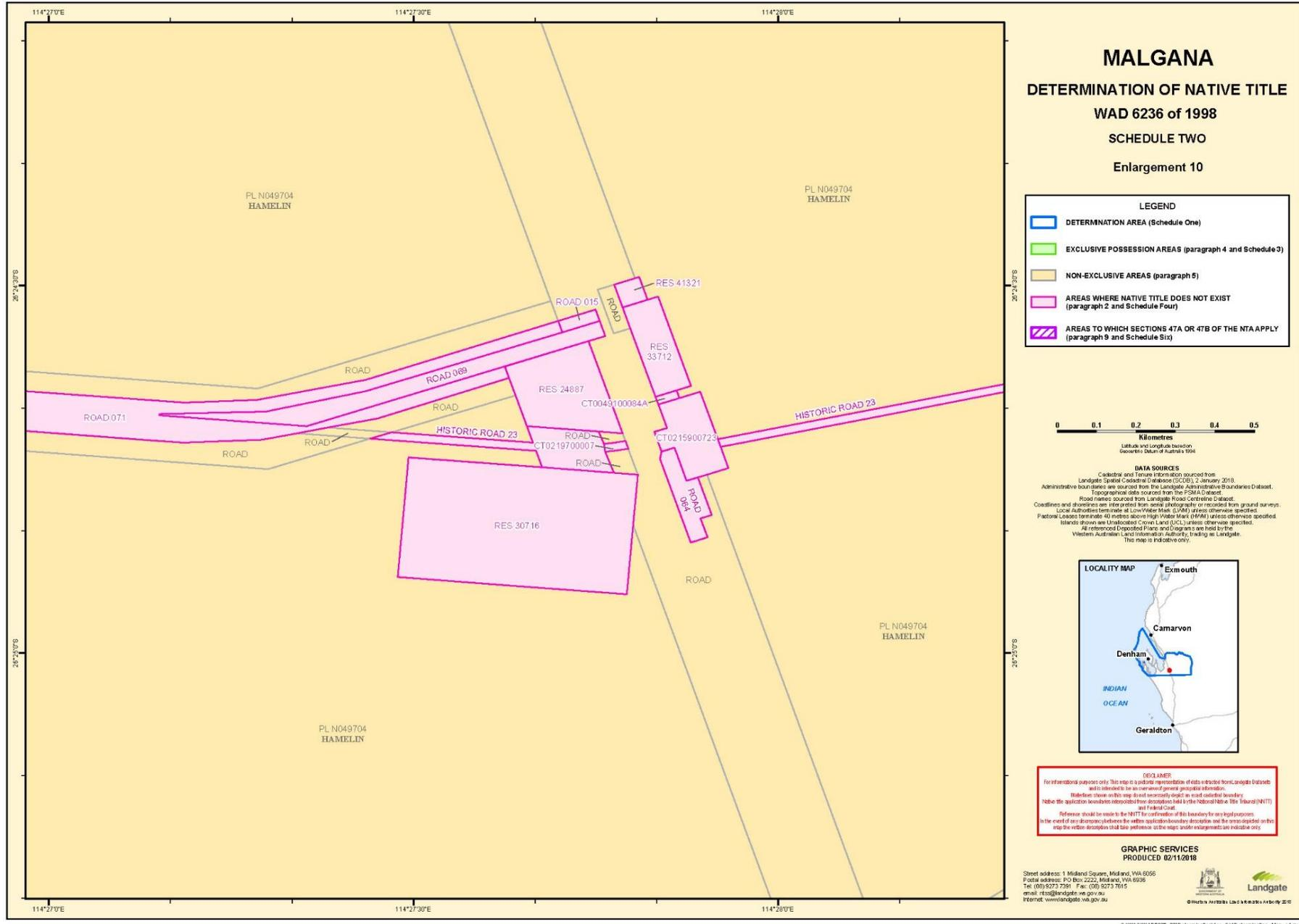


DISCLAIMER
 For informational purposes only. This map is a graphical representation of data extracted from Landgate Database and is intended to be used as a general reference only.
 Discrepancies shown on this map should be resolved based on the cadastral boundary.
 Native title application boundaries not shown from description held by the Aboriginal Title Tribunal (NTTI) and Federal Court.
 Reference should be made to the NNTT for confirmation of this boundary for any legal purposes.
 In the event of any discrepancy between the native title application boundary description and the information on this map the native title application shall take precedence as the maps and/or enlargements are indicative only.

**GRAPHIC SERVICES
 PRODUCED 02/11/2018**

Street address: 1 Midland Square, Midland, WA 6056
 Postal address: PO Box 2222, Midland, WA 6056
 Tel: (08) 9273 7391 Fax: (08) 9273 7615
 email: info@landgate.wa.gov.au
 internet: www.landgate.wa.gov.au





MALGANA
DETERMINATION OF NATIVE TITLE
WAD 6236 of 1998
SCHEDULE TWO
Enlargement 10

LEGEND

- DETERMINATION AREA (Schedule One)
- EXCLUSIVE POSSESSION AREAS (paragraph 4 and Schedule 3)
- NON-EXCLUSIVE AREAS (paragraph 5)
- AREAS WHERE NATIVE TITLE DOES NOT EXIST (paragraph 2 and Schedule Four)
- AREAS TO WHICH SECTIONS 47A OR 47B OF THE NTA APPLY (paragraph 9 and Schedule Six)



DATA SOURCES
 Cadastral and Tenure Information sourced from Landgate Spatial Cadastral Database (SCDB) 2 January 2018.
 Administrative boundaries are sourced from the Landgate Administrative Boundaries Dataset.
 Topographical data sourced from the PMA Dataset.
 Road names sourced from Landgate Road Centreline Dataset.
 Coastlines and shorelines are interpreted from aerial photography or recorded from ground surveys.
 Local Authorities form title of Low Water Mark (LWM) unless otherwise specified.
 Pastoral Leases terminate 40 metres above High Water Mark (HWM) unless otherwise specified.
 Islands shown are Unincorporated Crown Land (UICL) unless otherwise specified.
 All referenced Deposited Plans and Diagrams are held by the Western Australian Land Information Authority, trading as Landgate.
 This map is indicative only.



DISCLAIMER
 For informational purposes only. This map is a pictorial representation of cadastral, tenurial, and geographic data and is intended to be used as a general guide only.
 Boundaries shown on this map do not necessarily align with cadastral boundaries.
 Native title application boundaries are indicated by dashed lines and do not represent Native Title (NNT) or Federal Court.
 Reference should be made to the NNT for confirmation of this boundary for any legal purposes.
 In the event of any discrepancy between the written application boundary description and the area depicted on this map, the written description shall take precedence. Such maps and/or enlargements are indicative only.

GRAPHIC SERVICES
PRODUCED 02/11/2018
 Street address: 1 Midland Square, Midland, WA 6206
 Postal address: PO Box 2222, Midland, WA 6206
 Tel: (08) 9272 7561 Fax: (08) 9273 7615
 email: info@landgate.wa.gov.au
 Internet: www.landgate.wa.gov.au